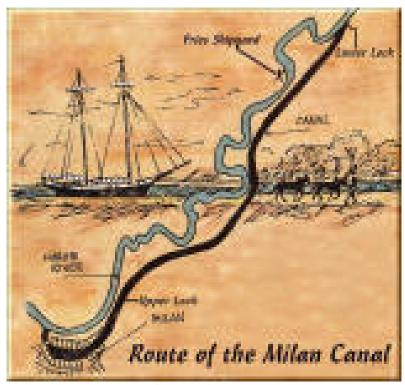
American Canal Society Canal Index

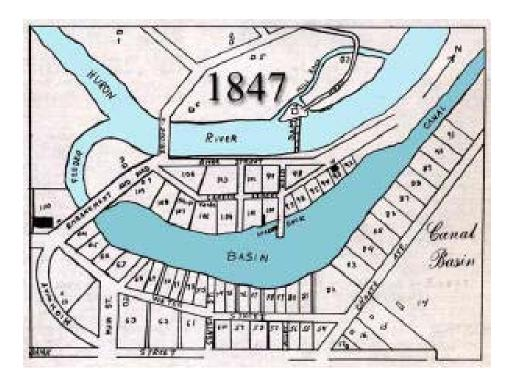
CANAL	ST	ATUS				ACS
						HAER
STATE/PROVINCE				LENGTH		LIFT LOCKS
		DATES IN USE	CANAL	SLACKWATER	TOTAL	No./SIZE
COUNTIES:						
LOCATION (Endpoints of Canal):	١	1				
	ENLARGEMENTS	-				
	E	2				
TOPOGRAPHIC MAPS:	RG	3				
	ΙŽ	4				
HISTORICAL SIGNIFICANCE:	ш		1			
PHYSICAL DESCRIPTION:						
NAMES & ADDRESSES OF GROUPS CONCERNED WITH CAN	IAL'S	PRESERVATION/RESTOR	ATION:			
BIBLIOGRAPHICAL SUMMARY:						
INDUDUCUED DECORDS BUSTOS ES AUTOS (OFFICE CO.	D	ADC Land D1 11"		Libraria (-)		
UNPUBLISHED RECORDS, PHOTOS, DRAWINGS (CEHR, HAER, HABS. Local or Regional Historical Societies, Libraries, etc.):						
EXISTING OR RECOMMENDED LANDMARK STATUS (CEHR, National Register, ETC.):						
Investigation made by:						Date:
Address:						



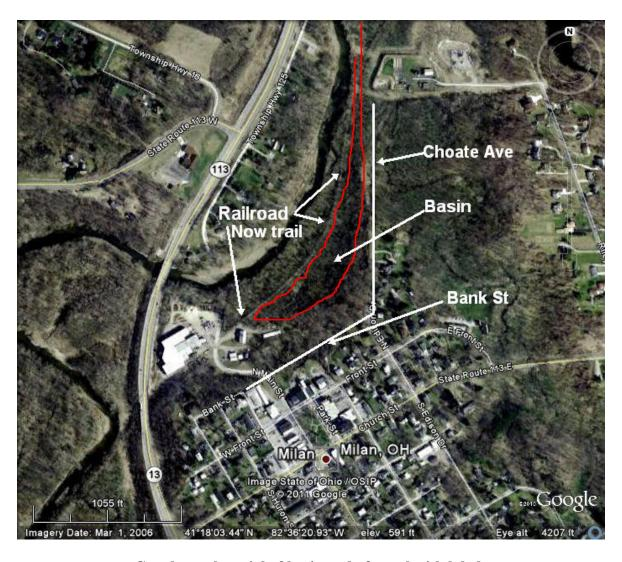
Historical Marker for the Milan Canal



Map from Milan web site



Map of canal basin at southern end of canal



Google earth aerial of basin end of canal with labels

Erie MetroParks

Huron River Greenway MetroPark



USER'S GUIDE

The canal ran from the parking area at Milan (lower left) to the Schooner Idaho historical marker, (Lower Lock). Despite the section of private property, all of the historical markers along the canal are accessible from nearby parking areas. Map is from the Erie Metro Parks web site